

CALL FOR WORK BIDS SPRING 2007

LOCATION: 2007B008

A. Oil and Gas Basin: Eagle Plain

B. Location: 2007B008

Grid Area(s)	66-20-137-30	66-20-137-45				
Section(s)	1 to 80	1 to 80				

Excluding:

Disposition **SDL 022** in portions of:
66-10-136-45 sections 1, 11, and 21

Total sections:

All or portions of 160 sections.

Total area:

417.7 square kilometres, more or less.

The map of Call for Work Bid Location 2007B008 is on the oil and gas website at http://www.emr.gov.yk.ca/oilandgas/rights_management_maps_and_data.html .

Spring 2007 Oil and Gas Call for Work Bids









Bid Location 2007B008
Eagle Plain
 417.7 Square Kilometres

Land Description for 2007B008

66-20-137-30 66-20-137-45
 1 to 80 1 to 80

EXCLUDING:

Disposition SDL 022 in portions of:
 66-10-136-45 sections 1, 11, and 21

-  Insets are for illustrative purposes only
-  Vuntut Gwitchin First Nation
-  Adjacent Bid Locations
-  Resource Basin
-  Existing Disposition
-  Map Sheet
-  Grid Area NAD83
-  Grid Section NAD83

